

### City of Kannapolis Planning and Zoning Commission Meeting

October 17, 2023 at 6:00 pm

### Agenda

- 1. Call to Order
- 2. Roll Call and Recognition of Quorum
- 3. Approval of Agenda
- **4. Approval of Minutes** September 19, 2023
- 5. Public Hearing
  - a. CZ-2023-05 Conditional Zoning Map Amendment Fairview Street

Public Hearing to consider a request to rezone four (4) properties located at 819, 821, and a portion of 823 Fairview Street and an unaddressed parcel on Fairview Street from City of Kannapolis Residential 8 (R8) zoning district to City of Kannapolis General Commercial-Conditional Zoning (GC-CZ) zoning district. The subject properties are approximately 2.58 +/- acres and further identified as Cabarrus County Parcel Identification Numbers 56230692880000, 56231602860000 and a portion of 56231612260000 and 56231622390000.

### b. CZ-2023-07 – Conditional Zoning Map Amendment – 2937 Lane Street

Public Hearing to consider a request to rezone property located at 2937 Lane Street from City of Kannapolis Agricultural (AG) zoning district to City of Kannapolis Light Industrial-Conditional Zoning (LI-CZ) zoning district to allow a towing business. The subject property is approximately 3.29 +/- acres and further identified as Cabarrus County Parcel Identification Number 56347012520000.

- 6. Cannon Boulevard Corridor Plan Update
- 7. Planning Director Update
  - a. Self-storage facilities
- 8. Other Business
- 9. Adjourn



### Planning and Zoning Commission October 17, 2023 Meeting

### **Staff Report**

**TO:** Planning and Zoning Commission

**FROM:** Ben Barcroft, Senior Planner

SUBJECT: Case #CZ-2023-05: Conditional Zoning Map Amendment

**Applicant: Thomas Propst** 

Request to conditionally rezone four (4) properties located at 819, 821, and a portion of 823 Fairview Street and an unaddressed parcel on Fairview Street.

### A. Actions Requested by Planning & Zoning Commission

- 1. Hold Public Hearing
- 2. Motion to adopt Statement of Consistency
- 3. Motion to adopt Resolution to Zone

### **B.** Decision and Required Votes to Pass Requested Actions

Section 2.3.B.(1).a of the Kannapolis Development Ordinance (KDO) allows the Planning and Zoning Commission to render a final decision on a rezoning request. If there is a denial, an approval by a vote of less than three-fourths, or an appeal of the decision, then only the City Council shall have final decision-making authority. Any final decision rendered by the Commission may be appealed within fifteen (15) days to the City Council.

### C. Background & Project Overview

The applicant, Thomas Propst, acting behalf of the property owners, is proposing to rezone approximately 2.58 +/- acres of property located at 819, 821, and a portion of 823 Fairview Street and an unaddressed parcel on Fairview Street, further identified as Cabarrus County Parcel Identification Numbers 56230692880000, 56231602860000 and a portion of 56231612260000 and 56231622390000, from City of Kannapolis Residential 8 (R8) zoning district to City of Kannapolis General Commercial-Conditional Zoning (GC-CZ) zoning district.

All four (4) properties are owned by Vicky Eudy and are the site of an existing lumber and building supply business. The intention of the proposed rezoning is to realign the existing general business zoning district to fit the current commercial site. The conditional rezoning will allow for other compatible uses while excluding some uses that may not be deemed suitable for the neighborhood.

### D. Fiscal Considerations

None

### E. Policy Issues

Section 2.5.A.(2).c of the KDO states that Amending the Zoning Map is a matter committed to the legislative discretion of the Planning and Zoning Commission or of the City Council, as authorized by this section. In determining whether to adopt or deny the proposed amendment, the Planning and Zoning Commission or the City Council, as applicable, may consider, and weigh the relevance of, whether and to what extent the proposed Zoning Map amendment:

1. Is the proposed rezoning consistent with the Comprehensive Plan and other applicable adopted City plans?

The properties are in the "Suburban Activity 2" and the "Urban Residential" Character Areas as designated in the *Move Kannapolis Forward 2030 Comprehensive Plan*. The Suburban Activity 2 Character Area lists retail, office, multifamily as primary uses and Institutional, light manufacturing, and single family attached residential are listed as secondary uses. The Urban Residential Character Area does not match the character of the area; however, the boundaries of the character areas are not intended to be exact. Therefore, the existing uses are consistent with the goals and objectives of the Plan.

2. Is the proposed rezoning in conflict with any provision of this Ordinance or the City Code of Ordinances?

No, the proposed rezoning is not in conflict with any ordinances.

3. Does the proposed rezoning correct an error in the existing zoning present at the time it was adopted?

Yes, the site has been used as a lumber yard however, it is zoned for residential uses.

4. Does the proposed rezoning allow uses that are compatible with existing and allowed uses on surrounding land and with the stability and character of any adjacent residential neighborhoods?

Yes, rezoning shall allow compatible uses, and conditions may be added to exclude uses not deemed suitable for the neighborhood. The applicant has suggested excluding the following uses: Shooting range, Tattoo or body-piercing establishment, Pawnshop, Liquor Sales (ABC Store), Tobacco and vape products store, Towing service, and Personal vehicle sales and rentals. Staff agree with this proposed condition.

5. Does the proposed rezoning ensure efficient development within the City, taking into consideration the capacity and safety of the street network, the adequacy of public facilities, the suitability of the land for the uses allowed under the existing zoning, and other relevant considerations?

Yes, this property is located adjacent to roads with adequate capacity and safety, and is a suitable use allowed under the requested zoning. This existing site is already connected to city services.

6. Does the proposed rezoning result in a logical and orderly development pattern, taking into consideration the size of the subject lands and the zoning and existing and proposed development on surrounding lands?

Yes, this proposed rezoning allows for continued use of an existing commercial building.

7. Does the proposed rezoning result in significant adverse impacts on the natural environment, including but not limited to water, air, noise, storm water management, wildlife, vegetation, wetlands, and the natural functioning of the environment?

No, there are no anticipated significant environmental impacts from rezoning this property. The new uses would be less intense than the current use.

### F. Legal Issues

None

### G. Finding of Consistency with Comprehensive Plan

Staff finds this rezoning **consistent** with the goals and policies of the *Move Kannapolis Forward 2030 Comprehensive Plan*, adopted by City Council, which designates the subject property as located within the "Suburban Activity 2" and the "Urban Residential" Character Areas in the *Move Kannapolis Forward 2030 Comprehensive Plan*. Staff finds the request for rezoning compatible with the surrounding zoning and it is not anticipated to have an adverse effect on the capacity or safety of the surrounding street network, nor anticipated to generate parking problems or any adverse impact on the environment.

### H. Staff Recommendation and Alternative Courses of Action

#### **Staff Recommendation**

The Planning and Zoning Commission may choose to approve or deny the petition as presented.

Based on the request being consistent with the *Move Kannapolis Forward 2030 Comprehensive Plan*, staff recommends approval for Zoning Map Amendment Case #CZ-2023-05 with the following conditions:

1. The permitted uses allowed by this rezoning shall exclude the following uses: Shooting range, Tattoo or body-piercing establishment, Pawnshop, Liquor Sales (ABC Store), Tobacco and vape products store, Towing service, and Personal vehicle sales and rentals.

### **Alternative Courses of Action**

#### **Motion to Approve (2 votes)**

1. Should the Commission choose to approve the request for rezoning as presented in Case #CZ-2023-05, a motion should be made to adopt the following Statement of Consistency:

**Statement of Consistency:** Staff finds this rezoning <u>consistent</u> with the goals and policies of the Move Kannapolis Forward 2030 Comprehensive Plan, adopted by City Council, which designates the subject property as located within the "Suburban Activity 2" and the "Urban Residential" Character Areas in the Move Kannapolis Forward 2030 Comprehensive Plan. Staff finds the request for rezoning compatible with the surrounding zoning and it is not anticipated to have an adverse effect on the capacity or safety of the surrounding street network, nor anticipated to generate parking problems or any adverse impact on the environment.

2. Should the Commission choose to approve Case #CZ-2023-05, a motion should be made to adopt the Resolution to Zone.

### **Motion to Deny (2 votes)**

1. Should the Commission choose to recommend denial of Case #CZ-2023-05, a motion should be made to adopt the following Statement of Consistency:

**Statement of Consistency:** The Planning and Zoning Commission finds this zoning map amendment as presented in Case #CZ-2023-05 to be <u>inconsistent</u> with the goals and policies of the **Move Kannapolis Forward 2030 Comprehensive Plan**, adopted by City Council, because (state reason(s)) and is unreasonable and not in the public interest because (state reason(s)).

2. Should the Commission choose to deny Case #CZ-2023-05, a motion should be made to deny the Resolution to Zone.

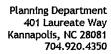
### I. Attachments

- 1. Rezoning Application
- 2. Vicinity Map
- 3. Zoning Map
- 4. 2030 Future Land Use and Character Map
- 5. Site Plan
- 6. Neighborhood Meeting Details
- 7. Notice of Public Hearing
- 8. List of Notified Properties
- 9. Letter to Adjacent Property Owners
- 10. Posted Public Notice Sign
- 11. Resolution to Adopt a Statement of Consistency
- 12. Resolution to Zone

### J. Issue Reviewed By:

- Planning Director
- Assistant City Manager
- City Attorney

	Planning and Zoning Commission October 17, 2023 Case #CZ-2023-05
5	





### **Conditional Zoning Map Amendment Checklist**

So that we may efficiently review your project in a timely manner, it is important that all required documents and fees listed on the "Submittal Checklist" below are submitted with your application. One or more of the required documents may be waived due to the size of the parcel, the proposed use or the adequacy of existing infrastructure servicing the location. Submit digitals and 1 hard copy of

p	plications and accompanying documents to the Planning Department at the address above.
	CONDITIONAL REZONING REQUEST
۱pj	nditional Rezoning — Request for an amendment to the Kannapolis Zoning Map.  proval authority — Planning and Zoning Commission.
1	Requested Rezoning Property Address: 819,821,823 Fairview St., Kannapolis NC 28023 plus 5623161226000  Applicant: Thomas Propst
	Proposed development: This request is to clean up the current zoning and make it consistent with the
	rest of the property.
	SUBMITTAL CHECKLIST
/	Pre-Application Meeting – send an email to planreviewappointment@kannapolisnc.gov
	Neighborhood Meeting (if required)
	Zoning Map Amendment Checklist and Application – Complete with all required signatures
	Preliminary Major Site Plan
	PDF format on disc containing all documents rotated and formatted in sequential order based upon cover page
	r Coat on (Coop A limited For Coop Lord Nation and natification for the property asympty natified (coa Eas Schodule))

#### PROCESS INFORMATION

Public Notification: This is a legislative process that requires a public hearing and public notification including newspaper notice, first-class mailed notice to adjacent property owners and a sign posted prominently on the property (Table 2.4.F(2) of the Kannapolis Development Ordinance [KDO]).

Review Process: All applications will be reviewed for compliance and then forwarded to the Planning and Zoning Commission for consideration at a public hearing which is held monthly on the 3rd Tuesday at 6:00pm in City Hall Laureate Center. The application and all fees must be paid prior to scheduling the public hearing.

Action by Planning and Zoning Commission: After conducting a public hearing, the Commission may: deny the application; conduct an additional public hearing on the application; or approve the application with conditions.

Scope of Approval: An affirmative vote of three-fourths of the members present and not excused from voting, shall be necessary to approve a conditional rezoning request. The approval of a rezoning does not authorize development activity, but does authorize the application to apply for a final major site plan. Any final decision rendered by the Commission may be appealed within fifteen (15) days to the City Council.

		e reviewed the Submittal Checklist and t			and
reviewed them for cor	npleteness and acc	curacy. I also acknowledge that my app	olication wil	l be rejected if incomplete.	
	Authentisies:				
Applicant's Signature:	for from		Date: _	08/29/23	

Revised: 03/2023



Planning Department 401 Laureate Way Kannapolis, NC 28081 704.920.4350

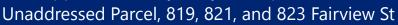
## CONDITIONAL ZONING MAP AMENDMENT APPLICATION Approval authority – Planning and Zoning Commission

Applicant Contact Information	Property Owner Contact Information ☐ same as applicant
Name: Thomas Propst	Name:Vickie Eudy
Address: 845 Church St. N. Suite 30	7 Address: 106 Evandale Rd
Concord, NC 28025	Kannapolis, NC 28081
Phone: 704 782 7777	Phone: 704 796 3930
Email: thomas@nparealestate.com	n <sub>Email:</sub> janesnana@windstream.net
Project Information Project Address: 819 Fairview St., Kannapo	olis NC
Parcel: See Exhibit A # of par (attach separate list if necessary)	
Current Zoning Designation: R8	Requested Zoning Designation: GC-CZ
Reason for map amendment: A portion of Gulle	edge Building Supply is already zoned GC.
	ng for the entire commercial property.
Condition(s) proposed by the applicant (attach separate Shooting range auto sales tattoo body piercing electrons	te sheet if necessary): The property owner will prohibit the following uses: ronic gaming, pawnshop, ABC, tobacco and vapor cigarettes,
no towing service and no vehic	cie tueling station.
requested, the property involved in this request	edged that if the property is conditionally rezoned as will be perpetually bound to the use(s) authorized and ubsequently changed or amended as provided for in the
for first	08/29/23
Applicant Signature Authentisism	Date
Vickie Eudy	08/29/23
Property Owner Signature	Date

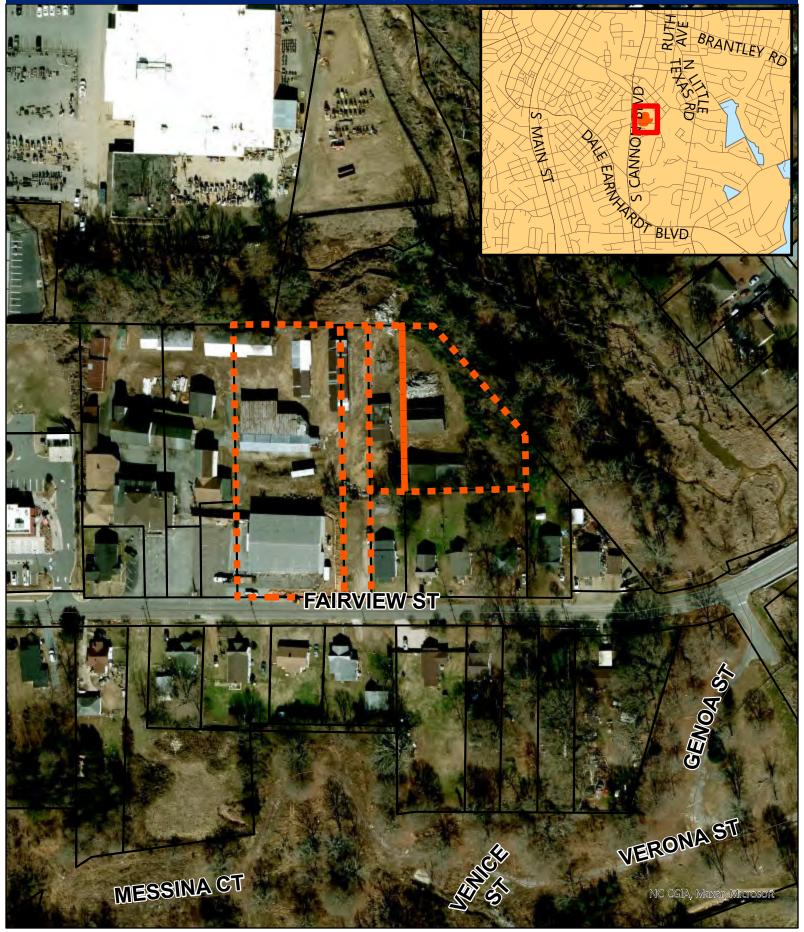


# Vicinity Map Case Number: CZ-2023-05







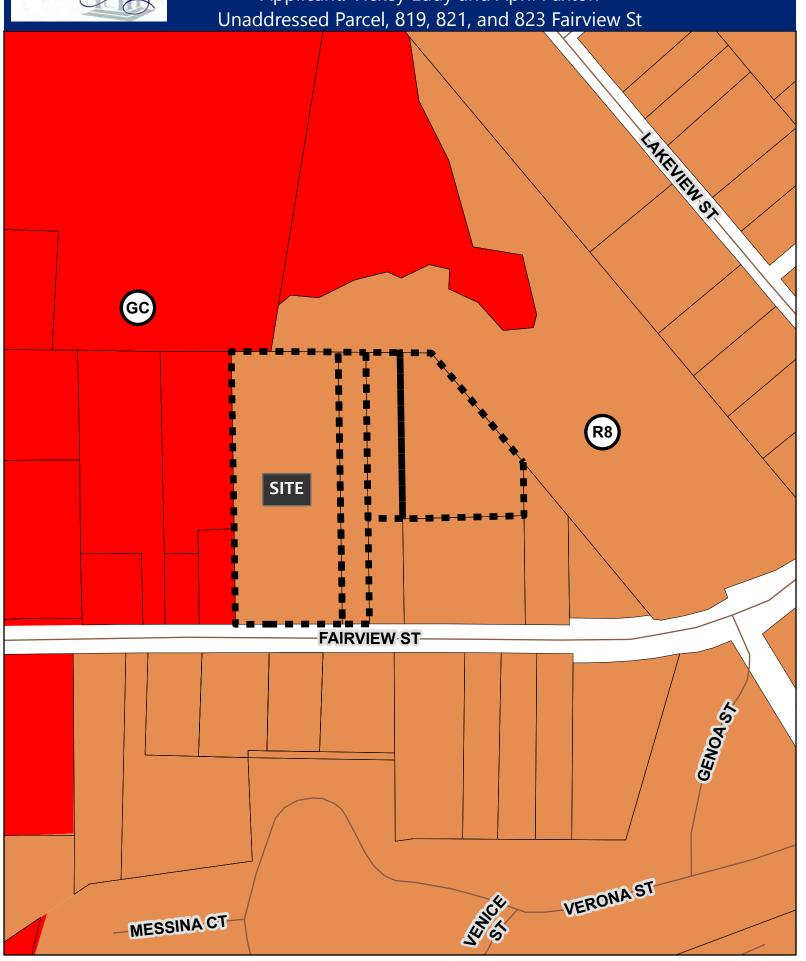




## Kannapolis Current Zoning Case Number: CZ-2023-05







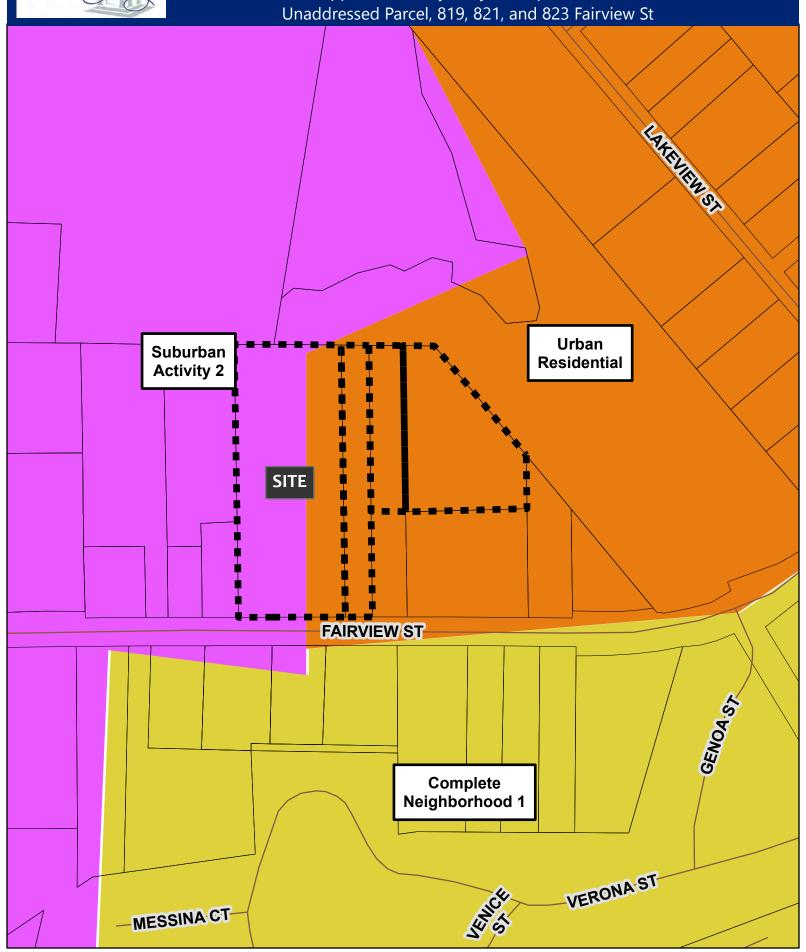


### Kannapolis 2030 Future Land Use Map

Case Number: CZ-2023-05







**EXHIBIT A** 

August 28, 2023

Rezoning of Cabarrus County, NC PIN #'s: 56230692880000, 56231602860000, a portion of 56231612260000 and 56231622390000

To the adjoining property owners:

In accordance with the procedures of the City of Kannapolis, we have been directed to invite you to discuss this proposal before an application can be filed. This will be an informal meeting to give you the opportunity to review proposed rezoning areas and discuss the proposal with the applicant and the property owners. This meeting will be held in addition to the established public meeting procedures of the Planning and Zoning Commission of Kannapolis, NC.

Gulledge Building Supply was established in 1951 and has always been a family-owned operation. The current zoning on the property is a combination of commercial zoned (GC) and residential zoned (R8). The property owners would like to establish a consistent zoning across all the properties that are currently being used as commercial.

The meeting to discuss this rezoning:

Date: September 6, 2023

Time: 5:00 PM

Location: 819 Fairview St., Kannapolis, NC

**From:** <u>t.propst@southcentralproperties.com</u> < <u>t.propst@southcentralproperties.com</u> >

Sent: Thursday, September 7, 2023 8:45 AM
 To: Ben Barcroft < bbarcroft@kannapolisnc.gov >
 Cc: Richard Smith < rsmith@kannapolisnc.gov >
 Subject: RE: Gulledge Rezoning - Fairview

CAUTION: This email originated from outside the City of Kannapolis email system. Do not click links or open attachments unless you recognize the sender and know the content is safe.

Good morning,

I wanted to let you guys know that no neighbors showed up yesterday afternoon for the community meeting.

I arrived at 819 Fairview St, Kannapolis, NC at 4:48PM.

I waiting on the property until 5:20 PM. The meeting was scheduled for 9/6/2023 at 5pm.

Thanks,

**Thomas** 

### **Order Confirmation**



Order# 0000849634

Client: CITY OF KANNAPOLIS Payor: CITY OF KANNAPOLIS

Phone: 7049204300 Phone: 7049204300

Account: 3143368 Account: 3143368

Address: BRIDGETTE BELL Address: BRIDGETTE BELL

KANNAPOLIS NC 28081 KANNAPOLIS NC 28081

Sales Rep Accnt Rep Ordered By Fax: 7049337463

aboan aboan Pam EMail: ap@kannapolisnc.gov

Total Amount \$455.44
Payment Amount \$455.44

Amount Due \$0.00 Tear Sheets Proofs Affidavits PO Number:

Tax Amount: 0 00 0 1

Payment Meth: Credit - Debit Card

 Ad Number
 Ad Type
 Ad Size
 Color

 0000849634-01
 CLS Legal
 2 X 46 li
 \$0.00

<u>Production Method</u> <u>Production Notes</u>

AdBooker (liner)

Draduot and Zone Blacement Besition #Incorte

Product and ZonePlacementPosition# InsertsCON Independent TribC-Legal AdsLegal Notices2

Run Schedule Invoice Text: NOTICE OF PUBLIC HEARING 401 Laureate Way,

Run Dates 10/ 6/2023, 10/13/2023

Product and Zone Placement Position # Inserts

NCC Online C-Legal Ads Legal Notices 7

**Run Schedule Invoice Text:** NOTICE OF PUBLIC HEARING 401 Laureate Way, **Run Dates** 10/ 6/2023, 10/ 7/2023, 10/ 8/2023, 10/ 9/2023, 10/10/2023, 10/11/2023, 10/12/2023

TagLine: NOTICEOFPUBLICHEARING401LAUREATEWAYKANNAPOLISNCPLANNINGZONINGCOMMISSIONTUESD

AYOCTOBER172023AT600PMCONDITIONALZONINGMAPAMENDMENT

KANNAPOLIS

NOTICE OF PUBLIC HEARING 401 Laureate Way, Kannapolis, NC

Planning & Zoning Commission
Tuesday October 17, 2023 at 6:00 pm

Conditional Zoning Map Amendment - CZ-2023-05 - Public Hearing to consider a request to rezone four (4) properties located at 819, 821, and a prion of 823 Fairview Street and an unaddressed parcel on Fairview Street from City of Kannapolis Residential 8 (R8) zoning district to City of Kannapolis General Commercial-Conditional Zoning (GC-CZ) zoning district. The subject properties are approximately 2.58 +/- acres and further identified as Cabarrus County Parcel Identification Numbers 562316028000000 and a portion of 56231612860000 and 56231622800000.

Conditional Zoning Map Amendment - CZ-2023-07 - Public Hearing to consider a request to rezone property located at 2937 Lane Street from City of Kannapolis Agricultural (AG) zoning district to City of Kannapolis Light Industrial-Conditional Zoning (LI-CZ) zoning district to allow a towing business. The subject property is approximately 3.29 +/- acres and further identified as Cabarrus County Parcel Identification Numbers 56347012520000.

Anyone who requires an auxiliary aid or service for effective communication, or a modification of policies or procedures to participate in a program, service, or activity of the City of Kannapolis, should contact the office of Tina H. Cline, Human Resource Director, by phone at 704-920-4302 or by email at tcline@Kannapolisnc.gov as soon as possible but no later than 48 hours before the scheduled event.

Publish: October 6, 13, 2023.

AcctName	MailAddr1	MailCity	MailState	MailZipCod
MICHAEL ADAMSKI	808 FAIRVIEW ST	KANNAPOLIS	NC	28083
SCOTT & TINA BYRNE	1050 LAKE WRIGHT RD	CHINA GROVE	NC	28023
G & M ALLEN PROPERTIES LLC	8918 CHERRYS FORD CT	HARRISBURG	NC	28075
GABRIEL GONZALEZ				
SOPHIE GUERRERO	824 FAIRVIEW ST	KANNAPOLIS	NC	28083
A B JR GULLEDGE ESTATE				
DOROTHY GULLEDGE	106 EVANDALE RD	KANNAPOLIS	NC	28081
MARY ROSEMAN JONES				
MARY ROSEMAN JONES ESTATE	8199 TERRACE GARDEN DR N UNIT 306	ST PETERSBURG	FL	33709
MITCHELL LUNSFORD	831 FAIRVIEW ST	KANNAPOLIS	NC	28083
MANUEL GERMAN BARRERA MARTINEZ	1500 KINGSTON DR	KANNAPOLIS	NC	28083
ANGELA MONTGOMERY	820 FAIRVIEW ST	KANNAPOLIS	NC	28083
R S BRASWELL CO INC A NC CORP	521 S CANNON BLVD	KANNAPOLIS	NC	28083
RUBEN ROMERO	2491 WILLOW POND LN SE	CONCORD	NC	28025
RAY G JR & MARIE P SIMS	816 FAIRVIEW STREET	KANNAPOLIS	NC	28083
SRT PROPERTIES LLC	7299 THREE SISTERS LN	CONCORD	NC	28027
BRUCE L WOODARD	846 FAIRVIEW ST	KANNAPOLIS	NC	28083
NORTHSTATE PROPERTY ADVISORS				
ATTN: THOMAS PROBST	845 CHURCH ST N STE 307	CONCORD	NC	28025
VICKIE EUDY	106 EVANDALE RD	KANNAPOLIS	NC	28081



October 3, 2023

Dear Property Owner:

Please be advised that the City of Kannapolis Planning & Zoning Commission will conduct a Public Hearing on Tuesday October 17, 2023 at 6:00 PM, at 401 Laureate Way, Kannapolis, NC for the following case:

CZ-2023-05 - Conditional Zoning Map Amendment - Four (4) parcels on Fairview Street.

The purpose of this Public Hearing is to consider a request to rezone four (4) properties located at 819, 821, and a portion of 823 Fairview Street and an unaddressed parcel on Fairview Street from City of Kannapolis Residential 8 (R8) zoning district to City of Kannapolis General Commercial-Conditional Zoning (GC-CZ) zoning district. The subject properties are approximately 2.58 +/- acres and further identified as Cabarrus County Parcel Identification Numbers 56230692880000, 56231602860000 and a portion of 56231612260000 and 56231622390000 (see reverse side of this letter for a map showing the location of this property).

As an abutting property owner, you are being notified of this public hearing in accordance with the requirements of the Kannapolis Development Ordinance. You are invited to attend the public hearing and will be provided an opportunity to speak to the Planning and Zoning Commission, if you believe it to be necessary for their decision making on this matter.

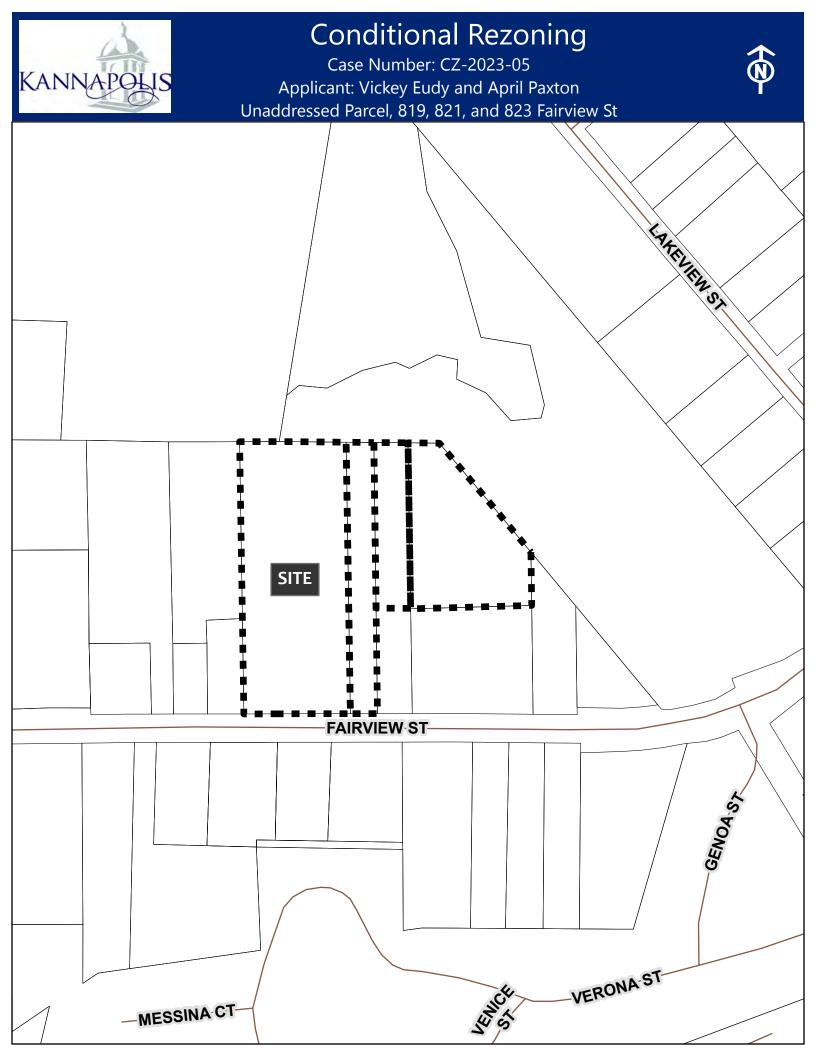
If you have any questions about the public hearing or request, please do not hesitate to call the Planning Department at 704.920.4355 or bbarcroft@kannapolisnc.gov.

Sincerely,

Ben Barcroft Senior Planner

Enclosure

Anyone who requires an auxiliary aid or service for effective communication, or a modification of policies or procedures to participate in a program, service, or activity of the City of Kannapolis, should contact the office of Tina H. Cline, Human Resource Director, by phone at 704-920-4302 or by email at <a href="mailto:tcline@kannapolisnc.gov">tcline@kannapolisnc.gov</a> as soon as possible but no later than 48 hours before the scheduled event.







### RESOLUTION TO ADOPT A STATEMENT OF CONSISTENCY WITH REGARD TO CASE #CZ-2023-05

WHEREAS, Sections 160D-604 and 160D-605 of the North Carolina General Statutes specify that when adopting or rejecting any zoning amendment, the governing board shall also approve a statement describing whether its action is consistent with an adopted comprehensive plan and any other officially adopted plan that is applicable and explain why the action taken is reasonable and in the public interest; and

**WHEREAS**, Section 2.3.B(1).a. of the Kannapolis Development Ordinance delegates final authority to the Planning and Zoning Commission on zoning map amendments subject to an affirmative vote of three-fourths of the Commission members present and not excused from voting, or if there is no appeal of the decision; and

WHEREAS, on October 17, 2023 the Planning and Zoning Commission conducted a public hearing to consider a request to rezone approximately 2.58 +/- acres of property located at 819, 821, and a portion of 823 Fairview Street and an unaddressed parcel on Fairview Street, (Cabarrus County Parcel Identification Numbers 56230692880000, 56231602860000 and a portion of 56231612260000 and 56231622390000) owned by Vickie Eudy, from City of Kannapolis Residential 8 (R8) to City of Kannapolis General Commercial-Conditional Zoning (GC-CZ) Zoning Designation.

**NOW, THEREFORE BE IT RESOLVED** The Planning and Zoning Commission finds this rezoning <u>consistent</u> with the goals and policies of the Move Kannapolis Forward 2030 Comprehensive Plan, adopted by City Council, which designates the subject property as located within the "Suburban Activity 2" and the "Urban Residential" Character Areas in the Move Kannapolis Forward 2030 Comprehensive Plan. Staff finds the request for rezoning compatible with the surrounding zoning and it is not anticipated to have an adverse effect on the capacity or safety of the surrounding street network, nor anticipated to generate parking problems or any adverse impact on the environment.

Adopted this the 17th day of October 2023:

Attest:	Chris Puckett, Chairman Planning and Zoning Commission
Pam Scaggs, Recording Secretary Planning and Zoning Commission	



### **RESOLUTION TO ZONE**

Case #CZ-2023-05

(819, 821, and a portion of 823 Fairview Street and an unaddressed parcel on Fairview Street)

### From City of Kannapolis Residential 8 (R8) to City of Kannapolis General Commercial-Conditional Zoning (GC-CZ) Zoning Designation

**WHEREAS**, Section 2.3.B.(1).a of the Kannapolis Development Ordinance (KDO) specifically delegates authority to the Planning and Zoning Commission to take final action on a rezoning application provided, if the application is approved by less than a three quarters majority of voting members or denied, or if the Planning and Zoning Commission's decision is appealed, the City Council shall make the final decision on the application; and

**WHEREAS**, the Commission conducted a public hearing on October 17, 2023 for consideration of rezoning petition Case #CZ-2023-05 as submitted to the City of Kannapolis Planning Department; and

**WHEREAS,** the request was to rezone approximately 2.58 +/- acres of property located at 819, 821, and a portion of 823 Fairview Street and an unaddressed parcel on Fairview Street, (Cabarrus County Parcel Identification Numbers 56230692880000, 56231602860000 and a portion of 56231612260000 and 56231622390000) owned by Vickie Eudy, from City of Kannapolis Residential 8 (R8) to City of Kannapolis General Commercial-Conditional Zoning (GC-CZ) Zoning Designation; and

**WHEREAS,** the Commission has approved the request for rezoning and found it to be consistent with the City of Kannapolis *Move Kannapolis Forward, 2030 Comprehensive Plan*, reasonable and in the public interest; and

**WHEREAS**, per Section 2.5.A.(2).c of the Kannapolis Development Ordinance, the Planning and Zoning Commission makes the following findings in support of and in analysis of the rezoning:

### 1. Is the proposed rezoning consistent with the Comprehensive Plan and other applicable adopted City plans?

The properties are in the "Suburban Activity 2" and the "Urban Residential" Character Areas as designated in the *Move Kannapolis Forward 2030 Comprehensive Plan*. The Suburban Activity 2 Character Area lists retail, office, multifamily as primary uses and Institutional, light manufacturing, and single family attached residential are listed as secondary uses. The Urban Residential Character Area does not match the character of the area; however, the boundaries of the character areas are not intended to be exact. Therefore, the existing uses are consistent with the goals and objectives of the Plan.

### 2. Is the proposed rezoning in conflict with any provision of this Ordinance or the City Code of Ordinances?

No, the proposed rezoning is not in conflict with any ordinances.

### 3. Does the proposed rezoning correct an error in the existing zoning present at the time it was adopted?

Yes, the site has been used as a lumber yard however, it is zoned for residential uses.

4. Does the proposed rezoning allow uses that are compatible with existing and allowed uses on surrounding land and with the stability and character of any adjacent residential neighborhoods?

Yes, rezoning shall allow compatible uses, and conditions may be added to exclude uses not deemed suitable for the neighborhood. The applicant has suggested excluding the following uses: Shooting range, Tattoo or body-piercing establishment, Pawnshop, Liquor Sales (ABC Store), Tobacco and vape products store, Towing service, and Personal vehicle sales and rentals. Staff agrees with this proposed condition.

5. Does the proposed rezoning ensure efficient development within the City, taking into consideration the capacity and safety of the street network, the adequacy of public facilities, the suitability of the land for the uses allowed under the existing zoning, and other relevant considerations?

Yes, this property is located adjacent to roads with adequate capacity and safety, and is a suitable use allowed under the requested zoning. This existing site is already connected to city services.

6. Does the proposed rezoning result in a logical and orderly development pattern, taking into consideration the size of the subject lands and the zoning and existing and proposed development on surrounding lands?

Yes, this proposed rezoning allows for continued use of an existing commercial building.


7. Does the proposed rezoning result in significant adverse impacts on the natural environment, including but not limited to water, air, noise, storm water management, wildlife, vegetation, wetlands, and the natural functioning of the environment?

No, there are no anticipated significant environmental impacts from rezoning this property. The new uses would be less intense than the current use.

**NOW, THEREFORE BE IT RESOLVED** by the City of Kannapolis Planning and Zoning Commission that the above referenced property, as shown on the site plan submitted to the City, be rezoned from City of Kannapolis Residential 8 (R8) Zoning Designation to City of Kannapolis General Commercial-Conditional Zoning (GC-CZ) Zoning Designation, subject to the following conditions:

1. The permitted uses allowed by this rezoning shall exclude the following uses: Shooting range, Tattoo or body-piercing establishment, Pawnshop, Liquor Sales (ABC Store), Tobacco and vape products store, Towing service, and Personal vehicle sales and rentals.

Adopted this the 17th day of October 2023:	
	Chris Puckett, Chairman
	Planning and Zoning Commission
Attest:	
Pam Scaggs, Recording Secretary	
Planning and Zoning Commission	



### Planning and Zoning Commission October 17, 2023 Meeting

### **Staff Report**

**TO:** Planning and Zoning Commission

**FROM:** Ben Barcroft, Senior Planner

**SUBJECT:** Case #CZ-2023-07: Conditional Zoning Map Amendment

**Applicant: Robert Mueller** 

Request to conditionally rezone property located at 2937 Lane Street to allow for a towing service.

### A. Actions Requested by Planning & Zoning Commission

- 1. Hold Public Hearing
- 2. Motion to adopt Statement of Consistency
- 3. Motion to adopt Resolution to Zone

### B. Decision and Required Votes to Pass Requested Actions

Section 2.3.B.(1).a of the Kannapolis Development Ordinance (KDO) allows the Planning and Zoning Commission to render a final decision on a rezoning request. If there is a denial, an approval by a vote of less than three-fourths, or an appeal of the decision, then only the City Council shall have final decision-making authority. Any final decision rendered by the Commission may be appealed within fifteen (15) days to the City Council.

### C. Background & Project Overview

The applicant and property owner, Robert Mueller, is proposing to rezone approximately 3.29 +/- acres of property located at 2937 Lane Street from City of Kannapolis Agricultural (AG) zoning district to City of Kannapolis Light Industrial – Conditional Zoning (LI-CZ) zoning district. The property is further identified as Cabarrus County Parcel Identification Number 56347012520000 and the applicant intends to utilize the property for a towing service business.

The subject property was voluntarily annexed into the City on September 12, 2022, and assigned the AG zoning district by the Planning and Zoning Commission on November 15, 2022 as a "holding" zoning until development plans are submitted.

### D. Fiscal Considerations

None

### E. Policy Issues

Section 2.5.A.(2).c of the KDO states that Amending the Zoning Map is a matter committed to the legislative discretion of the Planning and Zoning Commission or of the City Council, as authorized by this section. In determining whether to adopt or deny the proposed amendment, the Planning and Zoning Commission or the City Council, as applicable, may consider, and weigh the relevance of, whether and to what extent the proposed Zoning Map amendment:

1. Is the proposed rezoning consistent with the Comprehensive Plan and other applicable adopted City plans?

The property is in the "Employment Center" Character Areas as designated in the *Move Kannapolis Forward 2030 Comprehensive Plan*. While not a listed use, this use is compatible with the character area.

2. Is the proposed rezoning in conflict with any provision of this Ordinance or the City Code of Ordinances?

No, the proposed rezoning is not in conflict with any ordinances.

3. Does the proposed rezoning correct an error in the existing zoning present at the time it was adopted?

No, the subject property was recently annexed into the City of Kannapolis.

4. Does the proposed rezoning allow uses that are compatible with existing and allowed uses on surrounding land and with the stability and character of any adjacent residential neighborhoods?

Yes, rezoning shall allow compatible uses and conditions may be added to exclude uses not deemed suitable for the neighborhood. Staff is requesting that the applicant also agree that uses in the following categories not be permitted: Manufacturing, Assembly, or Fabrication, Waste-Related Uses, Industrial Services, Warehousing, Freight Movement, and Wholesale Sales.

5. Does the proposed rezoning ensure efficient development within the City, taking into consideration the capacity and safety of the street network, the adequacy of public facilities, the suitability of the land for the uses allowed under the existing zoning, and other relevant considerations?

Yes, this property is located adjacent to roads with adequate capacity and safety, and is a suitable use allowed under the requested zoning. Public water and sewer are not available to this site.

6. Does the proposed rezoning result in a logical and orderly development pattern, taking into consideration the size of the subject lands and the zoning and existing and proposed development on surrounding lands?

Yes, the requested zoning allows uses compatible with existing adjacent commercial sites.

7. Does the proposed rezoning result in significant adverse impacts on the natural environment, including but not limited to water, air, noise, storm water

### management, wildlife, vegetation, wetlands, and the natural functioning of the environment?

No, there are no anticipated significant environmental impacts from rezoning this property. The applicant, however, will need a completed site plan indicating that this project does not encroach on neighboring properties, the stream buffer, nor will any further tree clearing be completed on this site. The site plan must also indicate the percentage of impervious surface (max 80%).

### F. Legal Issues

None

### G. Finding of Consistency with Comprehensive Plan

Staff finds this rezoning **consistent** with the goals and policies of the *Move Kannapolis Forward 2030 Comprehensive Plan*, adopted by City Council, which designates the subject property as located within the "Employment Center" Character Area in the *Move Kannapolis Forward 2030 Comprehensive Plan*. Staff finds the request for rezoning compatible with the surrounding zoning and it is not anticipated to have an adverse effect on the capacity or safety of the surrounding street network, nor anticipated to generate parking problems or any adverse impact on the environment.

#### H. Staff Recommendation and Alternative Courses of Action

#### **Staff Recommendation**

The Planning and Zoning Commission may choose to approve or deny the petition as presented.

Based on the request being consistent with the *Move Kannapolis Forward 2030 Comprehensive Plan*, staff recommends approval for Zoning Map Amendment Case #CZ-2023-07 with the following conditions:

1. The permitted uses allowed by this rezoning shall exclude the following uses: Manufacturing, Assembly, or Fabrication, Waste-Related Uses, Industrial Services, Warehousing, Freight Movement, and Wholesale Sales.

### **Alternative Courses of Action**

### **Motion to Approve (2 votes)**

1. Should the Commission choose to approve the request for rezoning as presented in Case #CZ-2023-07, a motion should be made to adopt the following Statement of Consistency:

**Statement of Consistency:** Staff finds this rezoning **consistent** with the goals and policies of the *Move Kannapolis Forward 2030 Comprehensive Plan*, adopted by City Council, which designates the subject property as located within the "Employment Center" Character Area in

the *Move Kannapolis Forward 2030 Comprehensive Plan*. Staff finds the request for rezoning compatible with the surrounding zoning and it is not anticipated to have an adverse effect on the capacity or safety of the surrounding street network, nor anticipated to generate parking problems or any adverse impact on the environment.

2. Should the Commission choose to approve Case #CZ-2023-07, a motion should be made to adopt the Resolution to Zone.

### **Motion to Deny (2 votes)**

1. Should the Commission choose to recommend denial of Case #CZ-2023-07, a motion should be made to adopt the following Statement of Consistency:

**Statement of Consistency:** The Planning and Zoning Commission finds this zoning map amendment as presented in Case #CZ-2023-07 to be **inconsistent** with the goals and policies of the **Move Kannapolis Forward 2030 Comprehensive Plan**, adopted by City Council, because (state reason(s)) and is unreasonable and not in the public interest because (state reason(s)).

2. Should the Commission choose to deny Case #CZ-2023-07, a motion should be made to deny the Resolution to Zone.

#### I. Attachments

- 1. Rezoning Application
- 2. Vicinity Map
- 3. Zoning Map
- 4. 2030 Future Land Use and Character Map
- 5. Site Plan
- 6. Notice of Public Hearing
- 7. List of Notified Properties
- 8. Letter to Adjacent Property Owners
- 9. Posted Public Notice Sign
- 10. Resolution to Adopt a Statement of Consistency
- 11. Resolution to Zone

### J. Issue Reviewed By:

- Planning Director
- Assistant City Manager
- City Attorney

Planning Department 401 Laureate Way Kannapolis, NC 28081 704.920.4350



### **Conditional Zoning Map Amendment Checklist**

So that we may efficiently review your project in a timely manner, it is important that all required documents and fees listed on the "Submittal Checklist" below are submitted with your application. One or more of the required documents may be waived due to the size of the parcel, the proposed use or the adequacy of existing infrastructure servicing the location. Submit digitals and 1 hard copy of applications and accompanying documents to the Planning Department at the address above.

CONDITIONAL REZONING REQUEST		
Conditional Rezoning – Request for an amendment to the Kannapolis Zoning Map.  Approval authority – Planning and Zoning Commission.		
Requested Rezoning Property Address: 2937 LANE St. KANDAPOLIS, NC & Applicant: Robert MUELLE	28083	
Proposed development: Towing Company Office		
SUBMITTAL CHECKLIST		
Pre-Application Meeting – send an email to planreviewappointment@kannapolisnc.gov		
Neighborhood Meeting (if required)		
Zoning Map Amendment Checklist and Application – Complete with all required signatures		
Preliminary Major Site Plan	4.8.7	
PDF format on disc containing all documents rotated and formatted in sequential order based upon cover page		
Fee: \$925.00 (\$600 Application Fee, \$300 Legal Notices and notification fee, # of property owners notified [see Fee Sched	lule])	
PROCESS INFORMATION	والمراجع المتاريخ	
<b>Public Notification:</b> This is a legislative process that requires a public hearing and public notification inclunation, first-class mailed notice to adjacent property owners and a sign posted prominently on the property the Kannapolis Development Ordinance [KDO]).		
<b>Review Process:</b> All applications will be reviewed for compliance and then forwarded to the Zoning Commission for consideration at a public hearing which is held monthly on the 3rd Tuesday at 6 Laureate Center. The application and all fees must be paid prior to scheduling the public hearing.		
<b>Action by Planning and Zoning Commission:</b> After conducting a public hearing, the Commission may: deny the conduct an additional public hearing on the application; or approve the application with conditions.	e application;	
<b>Scope of Approval:</b> An affirmative vote of three-fourths of the members present and not excused from necessary to approve a conditional rezoning request. The approval of a rezoning does not authorize develout does authorize the application to apply for a final major site plan. Any final decision rendered by the Coappealed within fifteen (15) days to the City Council.	elopment activity,	
By signing below I acknowledge that I have reviewed the Submittal Checklist and have included the required surreviewed them for completeness and accuracy. I also acknowledge that my application will be rejected if included the required surreviewed them for completeness and accuracy.		
Applicant's Signature: Valf Ml Date: 8-29-23		

Planning Department 401 Laureate Way Kannapolis, NC 28081 704.920.4350



### CONDITIONAL ZONING MAP AMENDMENT APPLICATION

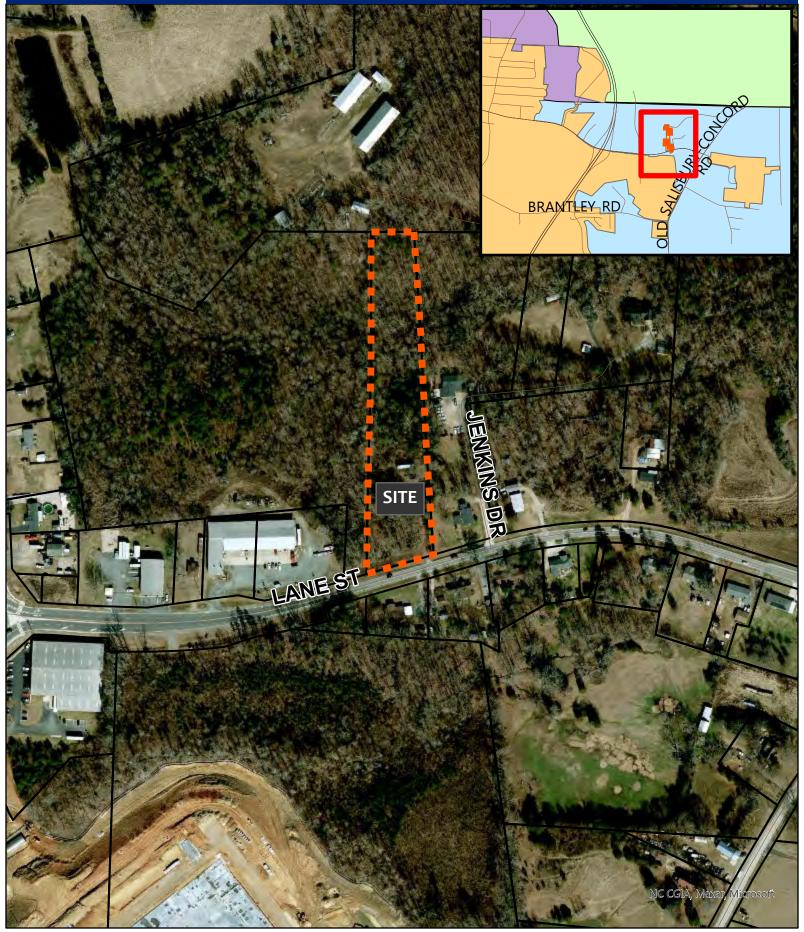
Approval authority - Planning and Zoning Commission

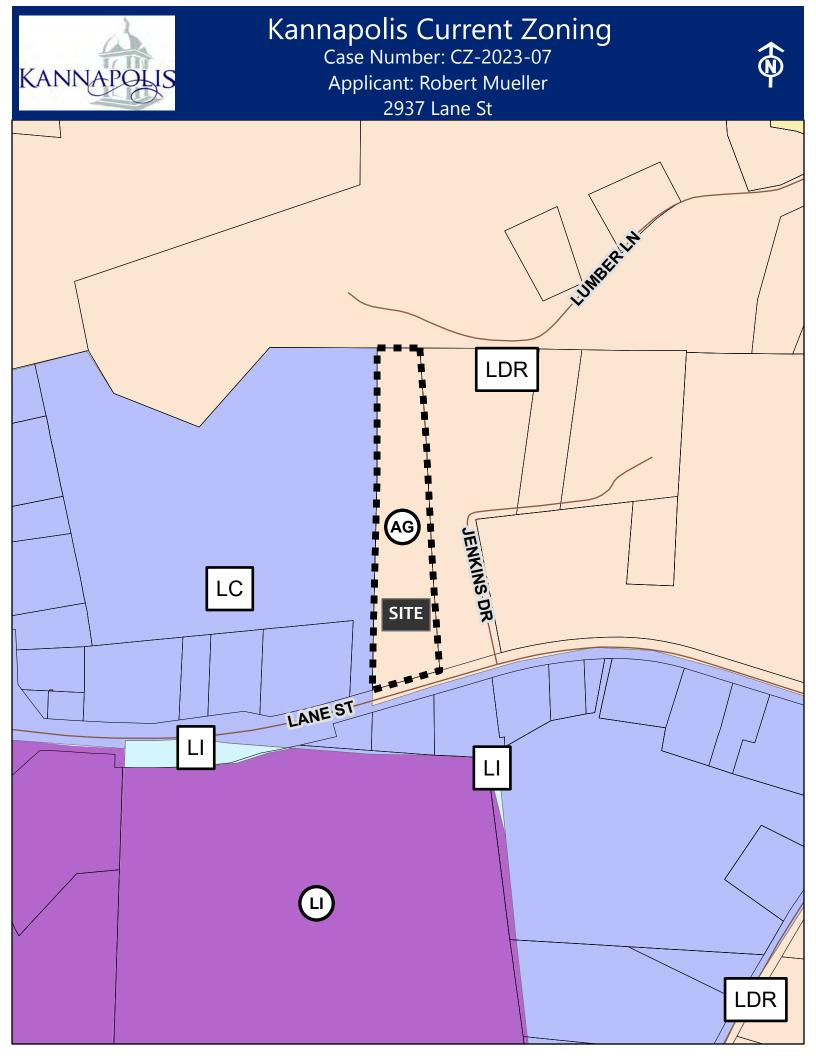
Applicant Contact Information	Property Owner Contact Information Asame as applican			
Name: Robert MUELLER Name:				
Address: 1254 CAROLYNAUE	Address:			
KANNAPOLIS NC 2808	Address:			
Phone: 704-707-5417	Phone:			
Email: Mueller 1717 @ Windstaz	Phone:  Email:			
Project Information Project Address: 2937 LANE 5+ 14 AND	NADOLS NC 38083			
Project Address: 470/ Lave 5	2 78			
Parcel: 56347012520000 # of par (attach separate list if necessary)	cels: Approx. size of parcels:			
Current Zoning Designation: Requested Zoning Designation: Function Requested Zoning Designation: Requested Zoning Designation: Requested Zoning Designation: Function Requested Zoning Properties Function Requested Representation Represen				
Reason for map amendment: RZZONING	BECAUSE OF ANEXATION.			
To A Towing CompANI	1.			
Condition(s) proposed by the applicant (attach separat	re sheet if necessary):			
requested, the property involved in this request v	edged that if the property is conditionally rezoned as will be perpetually bound to the use(s) authorized and ubsequently changed or amended as provided for in the			
Roll will	8-29-23			
Applicant Signature	Date			
That mell	8-23-23			
Property Owner Signature	Date			



Vicinity Map
Case Number: CZ-2023-07 Applicant: Robert Mueller 2937 Lane St





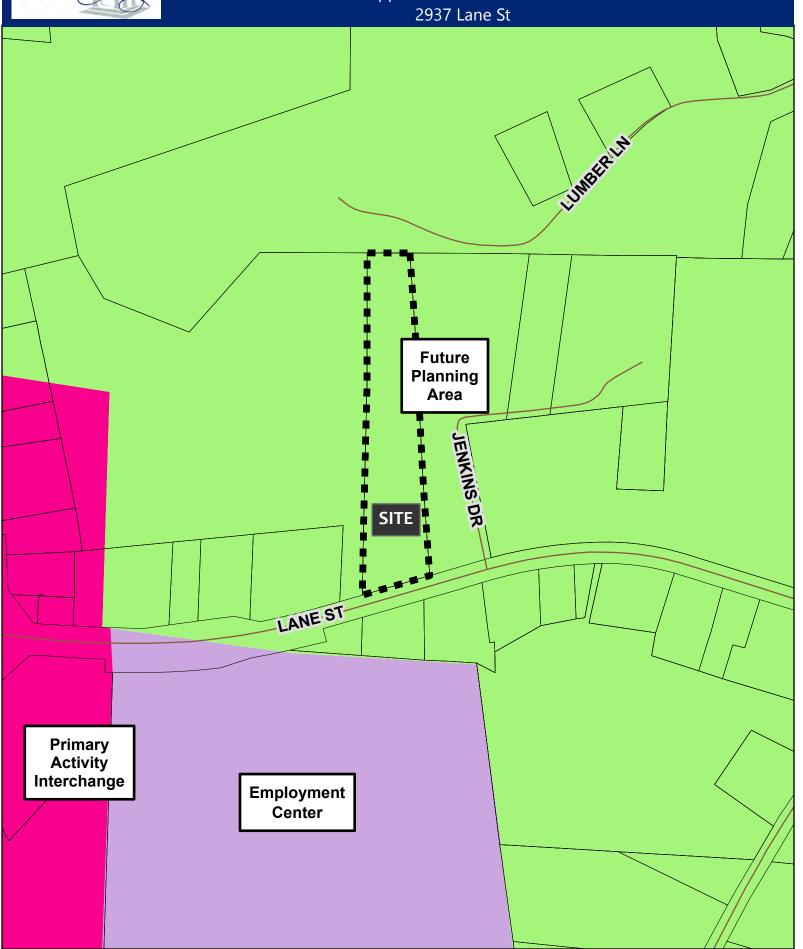




### Kannapolis 2030 Future Land Use Map

Case Number: CZ-2023-07 Applicant: Robert Mueller 2937 Lane St





SITE PLAN 2937 Lane Street Kannapolis, NC 28083 Parcel ID: 5634 70 1252 Property line scale 1"=70' Lot area: 3.29 Acres Graphic scale: Paper Size: 11"x17" Property line conta750ft PARKING **AREA** IP EXISTING BUILDING roofline wall line No.2937 **EXISTING** Property line Property line centerline Lane Street VICINITY MAP

### **Order Confirmation**



Order# 0000849634

Client: CITY OF KANNAPOLIS Payor: CITY OF KANNAPOLIS

Phone: 7049204300 Phone: 7049204300

Account: 3143368 Account: 3143368

Address: BRIDGETTE BELL Address: BRIDGETTE BELL

KANNAPOLIS NC 28081 KANNAPOLIS NC 28081

Sales Rep Accnt Rep Ordered By Fax: 7049337463

aboan aboan Pam EMail: ap@kannapolisnc.gov

Total Amount \$455.44
Payment Amount \$455.44

Amount Due \$0.00 Tear Sheets Proofs Affidavits PO Number:

Tax Amount: 0 00 0 1

Payment Meth: Credit - Debit Card

 Ad Number
 Ad Type
 Ad Size
 Color

 0000849634-01
 CLS Legal
 2 X 46 li
 \$0.00

<u>Production Method</u> <u>Production Notes</u>

AdBooker (liner)

Draduot and Zone Blacement Besition #Incorte

Product and ZonePlacementPosition# InsertsCON Independent TribC-Legal AdsLegal Notices2

Run Schedule Invoice Text: NOTICE OF PUBLIC HEARING 401 Laureate Way,

Run Dates 10/ 6/2023, 10/13/2023

Product and Zone Placement Position # Inserts

NCC Online C-Legal Ads Legal Notices 7

**Run Schedule Invoice Text:** NOTICE OF PUBLIC HEARING 401 Laureate Way, **Run Dates** 10/ 6/2023, 10/ 7/2023, 10/ 8/2023, 10/ 9/2023, 10/10/2023, 10/11/2023, 10/12/2023

TagLine: NOTICEOFPUBLICHEARING401LAUREATEWAYKANNAPOLISNCPLANNINGZONINGCOMMISSIONTUESD

AYOCTOBER172023AT600PMCONDITIONALZONINGMAPAMENDMENT

KANNAPOLIS

NOTICE OF PUBLIC HEARING 401 Laureate Way, Kannapolis, NC

Planning & Zoning Commission
Tuesday October 17, 2023 at 6:00 pm

Conditional Zoning Map Amendment - CZ-2023-05 - Public Hearing to consider a request to rezone four (4) properties located at 819, 821, and a prion of 823 Fairview Street and an unaddressed parcel on Fairview Street from City of Kannapolis Residential 8 (R8) zoning district to City of Kannapolis General Commercial-Conditional Zoning (GC-CZ) zoning district. The subject properties are approximately 2.58 +/- acres and further identified as Cabarrus County Parcel Identification Numbers 562316028000000 and a portion of 56231612860000 and 56231622800000.

Conditional Zoning Map Amendment - CZ-2023-07 - Public Hearing to consider a request to rezone property located at 2937 Lane Street from City of Kannapolis Agricultural (AG) zoning district to City of Kannapolis Light Industrial-Conditional Zoning (LI-CZ) zoning district to allow a towing business. The subject property is approximately 3.29 +/- acres and further identified as Cabarrus County Parcel Identification Numbers 56347012520000.

Anyone who requires an auxiliary aid or service for effective communication, or a modification of policies or procedures to participate in a program, service, or activity of the City of Kannapolis, should contact the office of Tina H. Cline, Human Resource Director, by phone at 704-920-4302 or by email at tcline@Kannapolisnc.gov as soon as possible but no later than 48 hours before the scheduled event.

Publish: October 6, 13, 2023.

AcctName1	MailAddr1	MailCity	MailState	MailZipCod
BRADY COOK LF EST	4951 LAKE FISHER RD	KANNAPOLIS	NC	28083
CRP/TCC METRO 63 LOGISTICS OWNER LLC				
C/O TC MIDATLANTIC DEVELOPMENT	1055 THOMAS JEFFERSON ST NW STE 600	WASHINGTON	DC	20007
MICHAEL & DOLLY HARTSELL	2960 LANE STREET	KANNAPOLIS	NC	28081
JAMES & KAREN JENKINS	6035 JENKINS DR	KANNAPOLIS	NC	28083
ROBERT & BERNADETTE MUELLER	1254 CAROLYN AVE	KANNAPOLIS	NC	28083
NORMAN & PENNY NEGRE	4731 MT PLEASANT RD	ROCKWELL	NC	28138
THOMAS & PATRICIA PRICE	6690 GOLDFISH RD	KANNAPOLIS	NC	28083
REGENCY HOLDINGS INC	6000 LUMBER LANE	KANNAPOLIS	NC	28081



October 3, 2023

Dear Property Owner:

Please be advised that the City of Kannapolis Planning & Zoning Commission will conduct a Public Hearing on Tuesday October 17, 2023 at 6:00 PM, at 401 Laureate Way, Kannapolis, NC for the following case:

CZ-2023-07 - Conditional Zoning Map Amendment - 2937 Lane Street

The purpose of this Public Hearing is to consider a request to rezone property located at 2937 Lane Street from City of Kannapolis Agricultural (AG) zoning district to City of Kannapolis Light Industrial-Conditional Zoning (LI-CZ) zoning district to allow a towing business. The subject property is approximately 3.29 +/- acres and further identified as Cabarrus County Parcel Identification Number 56347012520000 (see reverse side of this letter for a map showing the location of this property).

As an abutting property owner, you are being notified of this public hearing in accordance with the requirements of the Kannapolis Development Ordinance. You are invited to attend the public hearing and will be provided an opportunity to speak to the Planning and Zoning Commission, if you believe it to be necessary for their decision making on this matter.

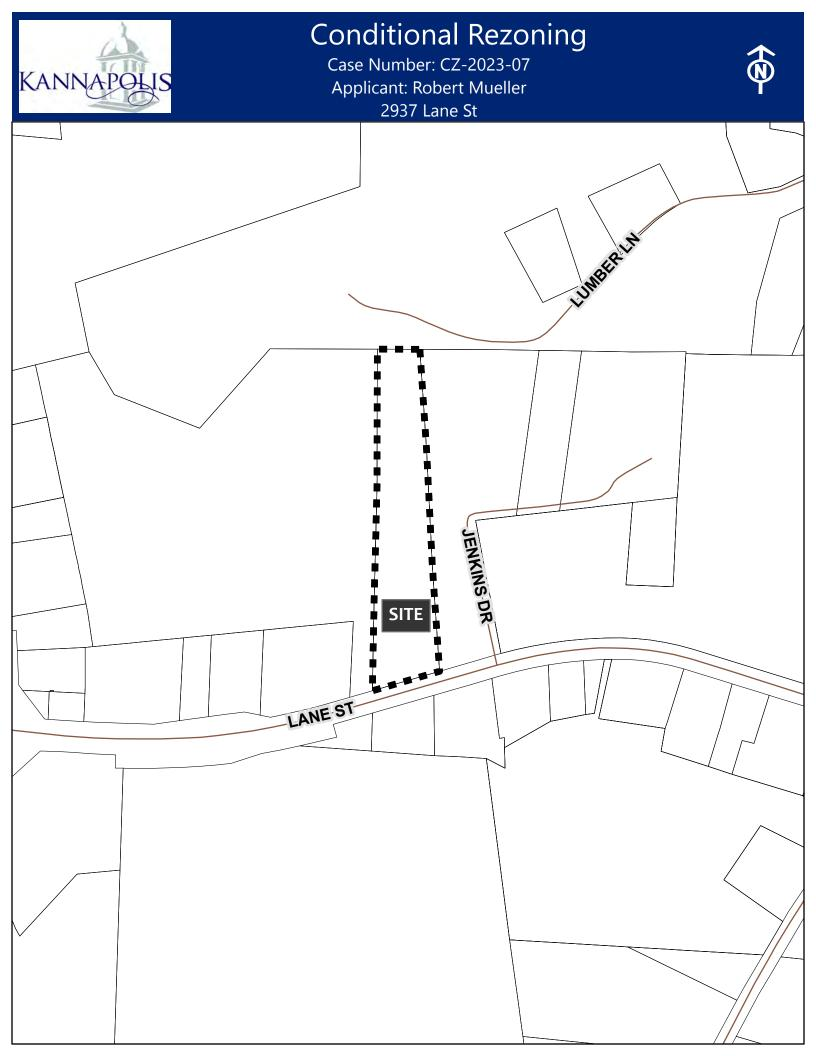
If you have any questions about the public hearing or request, please do not hesitate to call the Planning Department at 704.920.4355 or bbarcroft@kannapolisnc.gov.

Sincerely,

Ben Barcroft Senior Planner

Enclosure

Anyone who requires an auxiliary aid or service for effective communication, or a modification of policies or procedures to participate in a program, service, or activity of the City of Kannapolis, should contact the office of Tina H. Cline, Human Resource Director, by phone at 704-920-4302 or by email at <a href="mailto:tcline@kannapolisnc.gov">tcline@kannapolisnc.gov</a> as soon as possible but no later than 48 hours before the scheduled event.







### RESOLUTION TO ADOPT A STATEMENT OF CONSISTENCY WITH REGARD TO CASE #CZ-2023-07

WHEREAS, Sections 160D-604 and 160D-605 of the North Carolina General Statutes specify that when adopting or rejecting any zoning amendment, the governing board shall also approve a statement describing whether its action is consistent with an adopted comprehensive plan and any other officially adopted plan that is applicable and explain why the action taken is reasonable and in the public interest; and

**WHEREAS**, Section 2.3.B(1).a. of the Kannapolis Development Ordinance delegates final authority to the Planning and Zoning Commission on zoning map amendments subject to an affirmative vote of three-fourths of the Commission members present and not excused from voting, or if there is no appeal of the decision; and

WHEREAS, on October 17, 2023 the Planning and Zoning Commission conducted a public hearing to consider a request to rezone approximately 3.29 +/- acres of property located at 2937 Lane Street, (Cabarrus County Parcel Identification Number 56347012520000) owned by Robert and Bernadette Mueller, from City of Kannapolis Agricultural (AG) to City of Kannapolis Light Industrial-Conditional Zoning (LI-CZ) Zoning Designation.

**NOW, THEREFORE BE IT RESOLVED** The Planning and Zoning Commission finds this rezoning <u>consistent</u> with the goals and policies of the Move Kannapolis Forward 2030 Comprehensive Plan, adopted by City Council, which designates the subject property as located within the "Employment Center" Character Area in the Move Kannapolis Forward 2030 Comprehensive Plan. Staff finds the request for rezoning compatible with the surrounding zoning and it is not anticipated to have an adverse effect on the capacity or safety of the surrounding street network, nor anticipated to generate parking problems or any adverse impact on the environment.

Adopted this the 17th day of October 2023:

	Chris Puckett, Chairman
Attest:	Planning and Zoning Commission
Attest.	
Pam Scaggs, Recording Secretary	
Planning and Zoning Commission	



### RESOLUTION TO ZONE

Case #CZ-2023-07 (2937 Lane St)

### From City of Kannapolis Agricultural (AG) to City of Kannapolis Light Industrial-Conditional Zoning (LI-CZ) Zoning Designation

**WHEREAS**, Section 2.3.B.(1).a of the Kannapolis Development Ordinance (KDO) specifically delegates authority to the Planning and Zoning Commission to take final action on a rezoning application provided, if the application is approved by less than a three quarters majority of voting members or denied, or if the Planning and Zoning Commission's decision is appealed, the City Council shall make the final decision on the application; and

**WHEREAS**, the Commission conducted a public hearing on October 17, 2023 for consideration of rezoning petition Case #CZ-2023-07 as submitted to the City of Kannapolis Planning Department; and

**WHEREAS,** the request was to rezone a 3.29 +/- acres of property located at 2937 Lane Street, (Cabarrus County Parcel Identification Number 56347012520000) owned by Robert and Bernadette Mueller, from City of Kannapolis Agricultural (AG) to City of Kannapolis Light Industrial-Conditional Zoning (LI-CZ) Zoning Designation; and

**WHEREAS,** the Commission has approved the request for rezoning and found it to be consistent with the City of Kannapolis *Move Kannapolis Forward, 2030 Comprehensive Plan*, reasonable and in the public interest; and

**WHEREAS**, per Section 2.5.A.(2).c of the Kannapolis Development Ordinance, the Planning and Zoning Commission makes the following findings in support of and in analysis of the rezoning:

1. Is the proposed rezoning consistent with the Comprehensive Plan and other applicable adopted City plans?

The property is in the "Employment Center" Character Areas as designated in the *Move Kannapolis Forward 2030 Comprehensive Plan*. While not a listed use, this use is compatible with the character area.

2. Is the proposed rezoning in conflict with any provision of this Ordinance or the City Code of Ordinances?

No, the proposed rezoning is not in conflict with any ordinances.

3. Does the proposed rezoning correct an error in the existing zoning present at the time it was adopted?

No, the subject property was recently annexed into the City of Kannapolis.

4. Does the proposed rezoning allow uses that are compatible with existing and allowed uses on surrounding land and with the stability and character of any adjacent residential neighborhoods?

#### RESOLUTION TO ZONE (Case #CZ-2023-07) City of Kannapolis Agricultural (AG) to City of Kannapolis Light Industrial-Conditional Zoning (LI-CZ)

Yes, rezoning shall allow compatible uses and conditions may be added to exclude uses not deemed suitable for the neighborhood. Staff is requesting that the applicant also agree that uses in the following categories not be permitted: Manufacturing, Assembly, or Fabrication, Waste-Related Uses, Industrial Services, Warehousing, Freight Movement, and Wholesale Sales.

5. Does the proposed rezoning ensure efficient development within the City, taking into consideration the capacity and safety of the street network, the adequacy of public facilities, the suitability of the land for the uses allowed under the existing zoning, and other relevant considerations?

Yes, this property is located adjacent to roads with adequate capacity and safety, and is a suitable use allowed under the requested zoning. Public water and sewer are not available to this site.

6. Does the proposed rezoning result in a logical and orderly development pattern, taking into consideration the size of the subject lands and the zoning and existing and proposed development on surrounding lands?

Yes, the requested zoning allows uses compatible with existing adjacent commercial sites.

7. Does the proposed rezoning result in significant adverse impacts on the natural environment, including but not limited to water, air, noise, storm water management, wildlife, vegetation, wetlands, and the natural functioning of the environment?

No, there are no anticipated significant environmental impacts from rezoning this property. The applicant, however, will need a completed site plan indicating that this project does not encroach on neighboring properties, the stream buffer, nor will any further tree clearing be completed on this site. The site plan must also indicate the percentage of impervious surface (max 80%).

**NOW, THEREFORE BE IT RESOLVED** by the City of Kannapolis Planning and Zoning Commission that the above referenced property, as shown on the site plan submitted to the City, be rezoned from City of Kannapolis Agricultural (AG) Zoning Designation to City of Kannapolis Light Industrial-Conditional Zoning (LI-CZ) Zoning Designation, subject to the following conditions:

1. The permitted uses allowed by this rezoning shall exclude the following uses: Manufacturing, Assembly, or Fabrication, Waste-Related Uses, Industrial Services, Warehousing, Freight Movement, and Wholesale Sales.

Adopted this the 17th day of August 2023:	
	Chris Puckett, Chairman
	Planning and Zoning Commission
Attest:	
Pam Scaggs, Recording Secretary Planning and Zoning Commission	